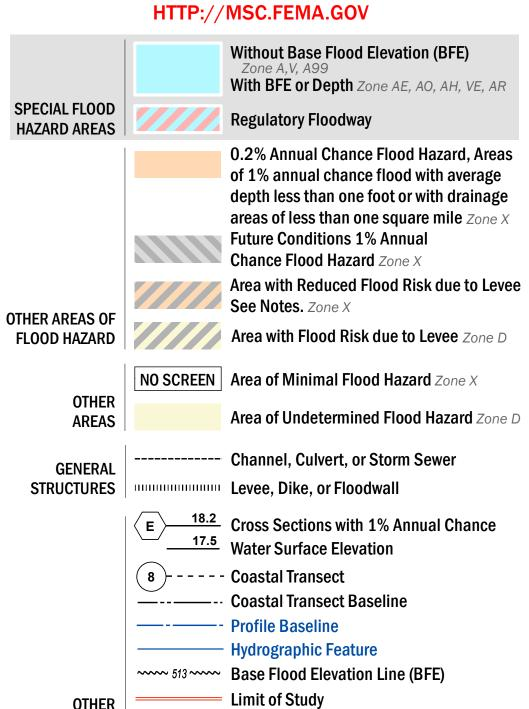


## FLOOD HAZARD INFORMATION

SEE FIS REPORT FOR DETAILED LEGEND AND INDEX MAP FOR FIRM PANEL LAYOUT THE INFORMATION DEPICTED ON THIS MAP AND SUPPORTING DOCUMENTATION ARE ALSO AVAILABLE IN DIGITAL FORMAT AT



**Jurisdiction Boundary** 

OTHER

**FEATURES** 

#### **NOTES TO USERS**

website at http://www.ngs.noaa.gov.

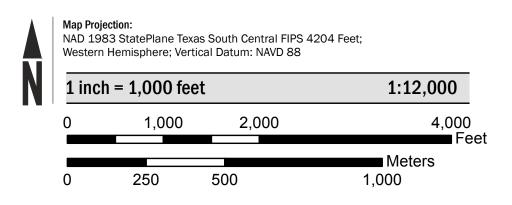
For information and questions about this Flood Insurance Rate Map (FIRM), available products associated with this FIRM, including historic versions, the current map date for each FIRM panel, how to order products, or the National Flood Insurance Program (NFIP) in general, please call the FEMA Map Information eXchange at 1-877-FEMA-MAP (1-877-336-2627) or visit the FEMA Flood Map Service Center website at http://msc.fema.gov. Available products may include previously issued Letters of Map Change, a Flood Insurance Study Report, and/or digital versions of this map. Many of these products can be ordered or obtained directly from the website.

Communities annexing land on adjacent FIRM panels must obtain a current copy of the adjacent panel as well as the current FIRM Index. These may be ordered directly from the Map Service Center at the number listed above. For community and countywide map dates refer to the Flood Insurance Study report for this jurisdiction. To determine if flood insurance is available in the community, contact your Insurance agent or call the National Flood Insurance Program at 1-800-638-6620.

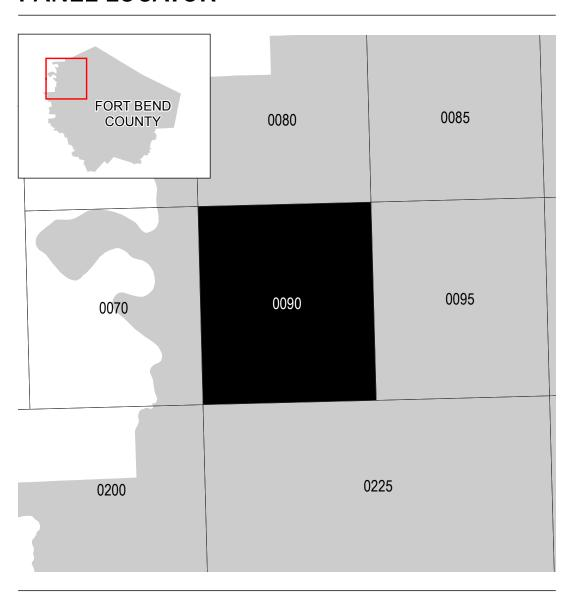
Base Map information shown on this FIRM was derived from multiple sources. The FEMA National Flood Hazard Layer (NFHL) data provided base transportation and city limit information, 2015. The Texas Natural Resources Information System (TNRIS) provided the Texas Department of Transportation (TxDOT) community boundaries and transportation layers dated 2015. Base map data was also provided by the Houston-Galveston Area Council (H-GAC) and from local communities and districts.

Local vertical monuments were used to create this map. To obtain current monument information, please contact the Information Services Branch of the National Geodetic Service at 301-713-3242 or visit the

## **SCALE**



# **PANEL LOCATOR**



#### NATIONAL FLOOD INSURANCE PROGRAM FLOOD INSURANCE RATE MAP

FORT BEND COUNTY, TEXAS PANEL 90 of 575

FEMA

National Flood Insurance Program



Panel Contains:			
COMMUNITY	NUMBER	PANEL	SUFFIX
FORT BEND COUNTY	480228	0090	М
SIMONTON, CITY OF	481564	0090	M
WESTON LAKES, CITY OF	481197	0090	M

**PRELIMINARY** 01/30/2017

> **VERSION NUMBER** 2.3.3.3 **MAP NUMBER** 48157C0090M **MAP REVISED**